







KOCHI METRO RAIL LIMITED

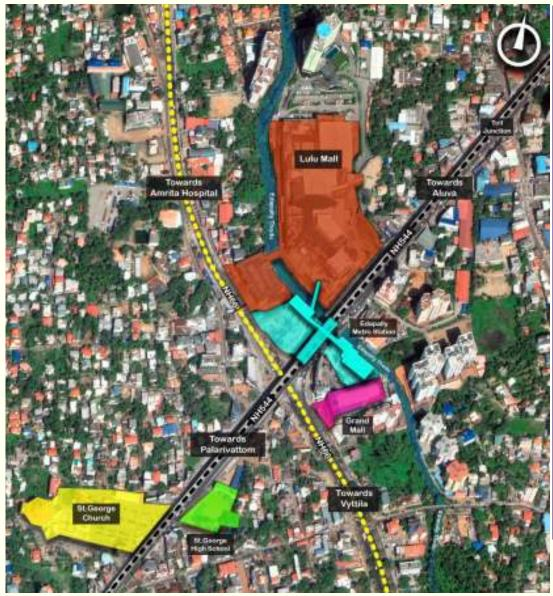
EDAPPALLY JUNCTION IMPROVEMENT AND PEDESTRIAN SAFETY PROJECT







EDAPPALLY JUNCTION – An Overview



- Confluence NH 544 (Salem to Edappally) with NH 66 (Panavel to Kanyakumari)
- Most busiest junction in Kerala (avg. footfall of 1.3 lakhs/day)
- Home to Lulu Shopping Mall (Largest in India), St. George Church, AIMS and Metro station
- Peak hour PCU 11000
- Entry to the city
- Highest per day ridership in metro (average of 24,000)



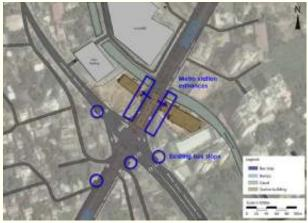






OBJECTIVE







- Extending Metro culture to the city, roads, buses, autos, public places etc.
- Seamless, safe and green pedestrian friendly footpath, place making and thereby encouraging NMT.
- Places below Flyover is always darkest place in a city, we want to convert it into people friendly circulation area.
- Fully illuminated to have a day feel even during the night to ensure safety of pedestrians
- Synchronising signals for pedestrians vehicle crossing
- Safety of women, senior citizens, children, differently abled persons etc.
- Reduce dust pollution, carbon footprint
- Save the valuable time Reduced accidents, fuel consumption and increased speed.
- Reduce conflict between different road users.









JUNCTION BEFORE WORK EXECUTION











JUNCTION DURING METRO WORK EXECUTION












BEFORE EXECUTION





Parking on footpath



No pedestrian crossing



Uneven footpath



Unauthorized parking



Improper drainage system



Lack of footpath



Lack of defined bus bays



Encroachment by hawkers & vendors











CHALLENGES



Encroachment evictions



Relocation of Auto-Rickshaw counter,
 Parking & unauthorised bike parking



• Identification & shifting Utilities



 Vehicle access for individual shop/properties

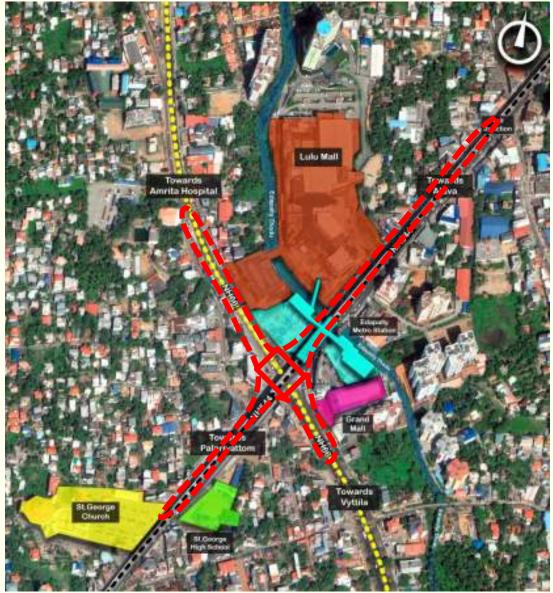








INITIATIVES AND ACCOMPLISHMENTS



- Initial proposal Foot over bride
- At-grade model proposed by CODATU
- Convincing various Stakeholders by conducting meetings & presentations
- An efficient pedestrian loop connecting all destinations
- An efficient Multimodal integration (bus, metro, auto-rickshaw)
- Place making under the flyover
- Pedestrian crossings distance reduced thereby improving Pedestrian safety
- Pedestrian plaza which indeed becomes a designed pause point
- A designed road intersection to control vehicle movement
- NMT Corridor of 2740 metres created.









THE TRANSFORMATION











THE TRANSFORMATION











Footpath width not less than standard width



Easing for pedestrian crossing from traffic Islands



Even footpath for the entire stretch



Bollards for blocking vehicle movement/parking on footpath







STICK NO BILLS

Dedicated prepaid auto stand











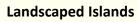
Greening with Trees and plants







Shaded pedestrian crossing


















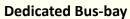








Hustle free footpaths





Signalling system and safe pedestrian crossings













Inter locking tiles for easy replacement and maintenance instead of cement paste tiles



Ample footpath lighting



Zebra crossing



Tactile









INTERCONNECTION WITH LULU MALL













MAINTENANCE MANAGEMENT PLAN

Road Maintenance - PWD & NH

Traffic Signals (Inc. Pelican signalling system) – Traffic Police through Sponsorship

Drainage – LSGD (Cochin Corporation & Kalamassery Municipality)

Trees – 'One tree for One shop Initiative' – Sponsorship of individual shop owners

Below Flyover – Pay & Park Agency, KMRL Advertising agency

Metro Station Premises – By KMRL

KMRL will act as a coordinator for all the above works









STATUS OF NMT WORKS UNDERTAKEN BY KMRL

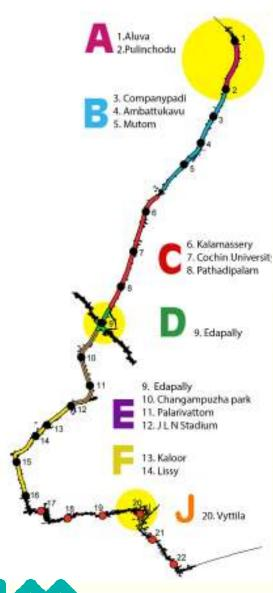
LIST OF STATIONS

- 1. Aluva
- 2. Pulinchodu
- 3. Companypady
- 4. Ambatukavu
- 5. Muttom
- 6. Kalamassery
- 7. Cochin University
- 8. Pathadipalam
- 9. Edapally
- 10. Changampuzha park
- 11. Palarivattom
- 12. J L N Stadium
- 13. Kaloor
- 14. Lissie
- 15. M G Road
- 16. Maharaja's college
- 17. Ernakulam South
- 18. Kadavanthra
- 19. Elamkulam
- 20. Vyttila
- 21. Thaikoodam
- 22. Petta

Companypadi to Maharaja's college excluding Edapally

Aluva to Maharaja's college

Aluva to Maharaja's college



Aluva Junction Improvement Work

Station oriented development works (Package : 1)

C Station oriented development works (Package : 2)

Edapally Junction Improvement Work

E Improvement of Edapally – High court road

Footpath and drain development works

G Landscaping of median below 13 stations

Station underside elastomeric painting

Supply and fabrication of canopy structures and bus stops for all stations

Vyttila Junction Improvement Work



in-Property





























THE TRANSFORMATION

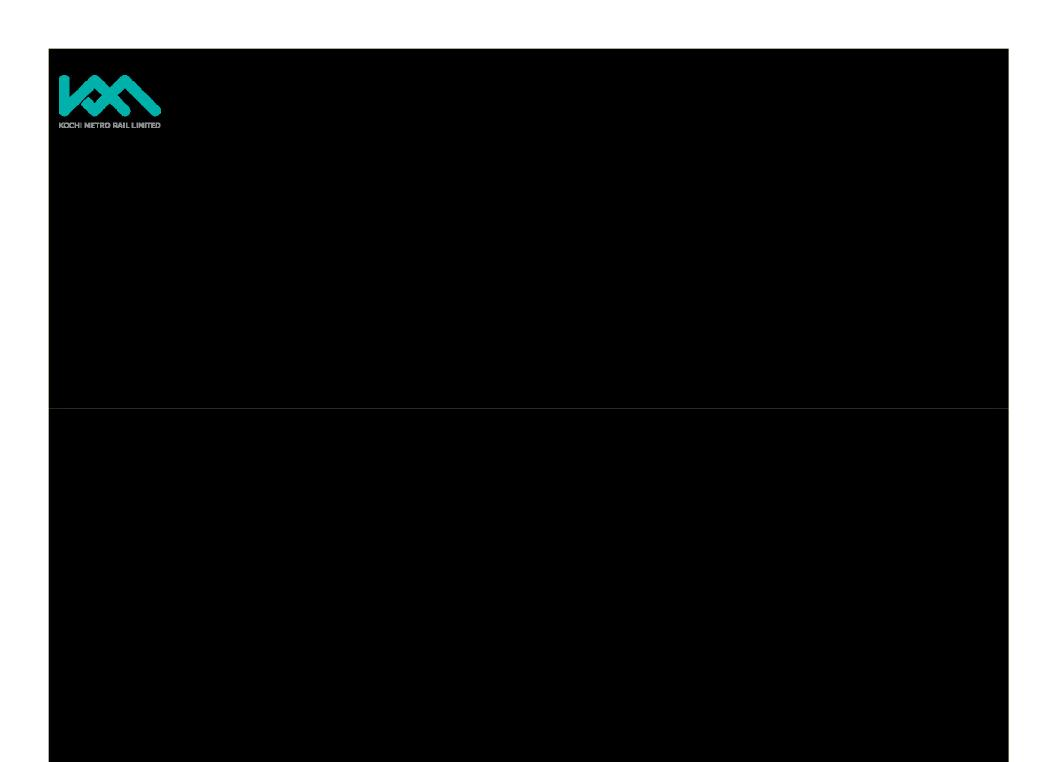












CONCLUSION

'Successful implementation of an efficient, safe & sustainable Pedestrian friendly at-grade circulation system with urban place making in a busiest junction, on an experimental basis, nurturing Metro culture.







